

RELATED

No.	Revision
1	REVISED PER PLANNING BOARD COMMENTS
2	ISSUED TO TOWN BOARD
3	ISSUED TO TOWN BOARD
4	ADOPTED NOVEMBER 22, 2010

	LEGEN	LEGEND:		
	Major Road	ds		
		MR-64-40	40′	with 64' ROW (Parking both
		MR-50-26	26′	with minimum 50′ ROW (No
	Collector R	Collector Roads		
		CR-50-28-A,B	28′	with 50' ROW(With Parking
		CR-50-26	26′	with 50' ROW (No Parking)
	Local Road	S		
I		LR-50-28	28'	with 50' ROW (With Parking,
		LR-50-26.5	26.5	5' with 50' ROW (With Parking,
		LR-50-24	24'	with 50' ROW (No Parking)
		LR-50-24H	24'	with 50′ ROW (No Parking) H
		LR-50-18	18′	with 50' ROW (One Way, No
		LR-80-60	60′	with 80' ROW (Diagonal Park
	Country La	ine		
		CL-50-20-A	20'	with 50′ ROW (Two way, No F
		CL-50-20-B	20′	with 50' ROW (One way, With
		CL-60-16	32′	with 60' ROW (Two-way bou
	Private Roa	ads		
		PR-50-24-A	24′	with 50' Private ROW (No Pa
1				

PR-50-24H

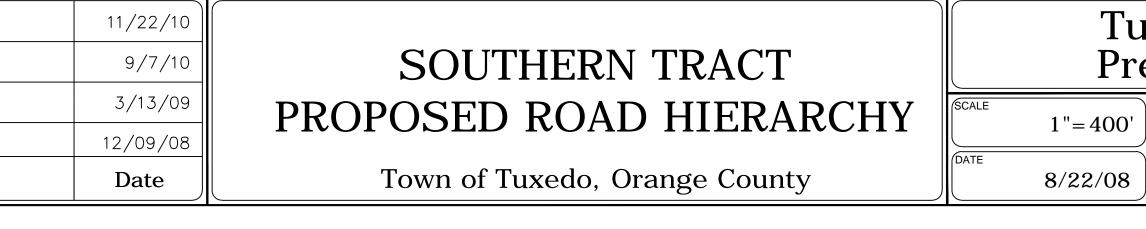
PR-50-20-A

PR-34-34

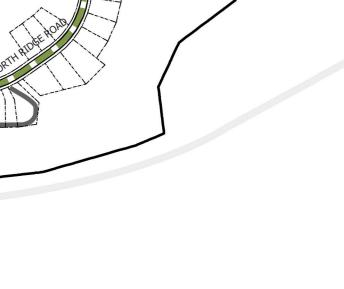
PA-16-16

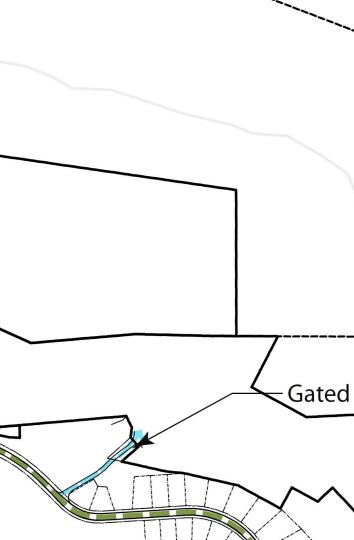
EA-20-16

Emergency / Fire Access



	Gated Emergency Entry
Noorth Rode H	





NORTH RIDGE ROAD

th sides) No Parking)

ing, One Side)

ng, One Side) ng, One Side) ) Hammerhead No Parking) Cul de sac Parking)

lo Parking) Vith Parking) oulevard, No Parking)

Parking) 24' with 50' Private ROW (No Parking) Hammerhead 20' with 50' Private ROW (Two way, No Parking) 34' with 34' Private ROW (Two way, With Parking) 16' Alley (Two Way, No Parking)

16' Stabilized emergency / Fire access



 $\sim$ 

